Mohawk Gateway Streetscape Project

Improving the Southern Gateway

Town of Waterford





This presentation was prepared with funding provided by the New York State Department of State under Title 11 of the Environmental Protection Fund.

Purpose of Today's Meeting

- Introduce the Mohawk
 Gateway Streetscape
 Project
- Understand Existing
 Conditions
- Present Streetscape
 Design Ideas
- Feedback/Comments
- Plan for Next Steps

Local Waterfront Revitalization Plan

- A Town and Village planning project, adopted in 2009
- Addresses strategies to balance economic
 - development/waterfront uses and environmental protection
- A voluntary, grass roots effort coordinated between local and state governments, businesses, environmental interests, private organizations, and community citizens.

Local Waterfront Revitalization Plan

- Assesses opportunities & constraints, and established desired future for waterfront.
- Provides strategy for achieving vision for waterfront, and identifies long-term uses and specific projects to implement.
- Mohawk Gateway Streetscape Project was one project proposed in LWRP.

Mohawk Gateway Streetscape Project

1 Mile To Waterford Village

Lock 2

Fulton St.

Project Area

Saratoga Ave

McDonald's Restaurant

Phillips _ Hardware

Steward's Shops -Island Wash Laund. Wine & Liquors

> Lefebvre -Chiropractic

Residential Area

Cutton S

Welcome Sign with Seating Area

589 ft

2001

Existing

Conditions

Residential Area

Waterford Beverage Stanley H. Callkins Ins.

-Towpath Tavern

Waterford Historic Museum

Residential Area

- Gateway To Waterford

Beginning of Scenic Byway

Project Goals

- Improve aesthetics of gateway area
- Promote goals and projects included in the Town/Village LWRP to revitalize waterfront areas
- Augment visitation to the Museum
- Increase private investment in the area
- Promote pride in the area and enhance quality of life

Town and Consultant Team Members

- Town of Waterford
- Citizen Advisory Group representing McDonald's,
 Stewart's, Dr. Lefebvre, Towpath Tavern, and Town, Waterford
 Historical Museum & Cultural
 Center
- NYS Department of State

Project Consultants

- Adirondack Mountain Engineering
- Community Planning & Environmental Associates
- Studio A Landscape Architects

NYS Grant and Project Time Lines

- LWRP Implementation Grant awarded for \$740,000 in 2016
- Engineering, planning and design consultants retained
- Citizen Advisory Committee formed
- Project includes design, bidding, public input, and construction
- Project to be completed by September, 2019

Major Tasks to be Accomplished

- Evaluation of existing streetscape conditions
- Design of streetscape improvements to
 - Facilitate park and museum access
 - Museum enhancement feasibility study
 - Improve aesthetics on street
 - Enhance gateway to Town and Northside Historic District
- Public Input
- Development of Construction
 Plans and Bid Documents
- Construction of Improvements

Specific Goals for Streetscape Project

The project will address improvements related to:

Signs

- Sidewalks
- Landscaping, including trees and planters
- Lighting
- Street furniture, and other amenities
- Improve Museum access

First intersection / _____ crosswalk at Gateway Inconsistent areas of _____ pavement and grass

Only vehicular lighting-No pedestrian scale lighting for sidewalks

Sidewalk is at a close proximity to residence

Sidewalk is at it's mid-life and has the potential to last a few more years or could be replaced

Saratoga Ave. facing south towards bridge

Existing Conditions

Area is cluttered with signage and poles Beginning of streetscape design/ Business District

No inviting signage to direct visitors to Waterford Museum Street is very narrow for two lane traffic

Saratoga Ave. facing south - car view of Museum Lane.

Existing Conditions



Overgrown shrubs interfering with sidewalk

Only vehicular lighting. No pedestrian scale lighting for sidewalks

No street trees to calm traffic

Uneven sidewalk is a potential trip hazard

No stormwater management devices present

Some areas of curb are in disrepair

Inconsistent areas of pavement and grass.

No buffer between sidewalk and street

Saratoga Ave. facing north next to plaza Existing Conditions



Only vehicular lighting. — No pedestrian scale lighting Fast moving street traffic. — Difficult for pedestrians to cross


Potential area bench seating Guardrail is the only buffer to sidewalk from parking

No stormwater management devices pres-

Sidewalk is inconsistent

Saratoga Ave. facing north next to plaza

Existing Conditions



Three lane entry/exit with fast moving traffic. Difficult for pedestrians to cross There is a potential to reduce all plaza entries/exits to 2 lanes (24 feet)

No buffer between street and sidewalk

No sidewalk lighting

No traffic calming measures present or pedestrian crosswalk to encourage pedestrian use

Saratoga Ave. facing west accross from Stewards



Existing Conditions

No traffic calming measures or crosswalks to encourage pedestrian safety

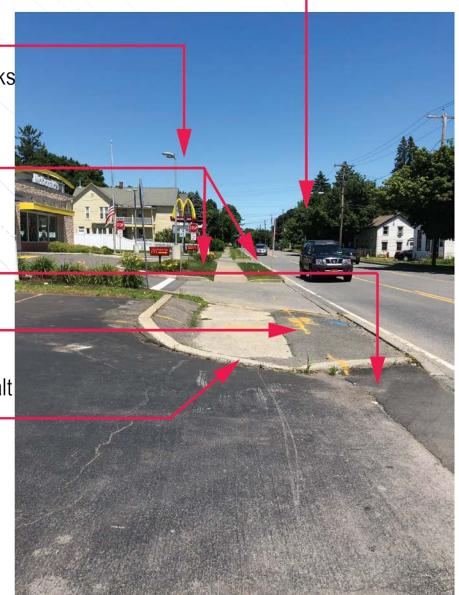
Only vehicular lighting.No pedestrian scale lighting for sidewalks

Potential area for bench seating and street tree buffer

Fast moving traffic entering parking - area.

No buffer between sidewalk and street. No stormwater management device to capture run-off from asphalt Potential trip hazard at uneven surface on sidewalk.


Saratoga Ave. facing north next to Phillips Existing Conditions



Pedestrian Crosswalks











Design Ideas



Rain Gardens & Planting











Pedestrian Scale Dark Sky Lighting









Benches/Amenities











Design Ideas

New sidewalk, raingardens and planting strips north bound on Saratoga Ave. right side of street.

Also added:

- Pedestrian scale lighting
- Street trees



New crosswalk across Saratoga Ave.

Also added:

- Pedestrian scale lighting
- Street trees
- Planting strips
- Rain gardens



New crosswalk at plaza entry/exit and across Saratoga Ave

Also added:

- Pedestrian scale lighting
- Street trees
- Planting strips
- Rain gardens

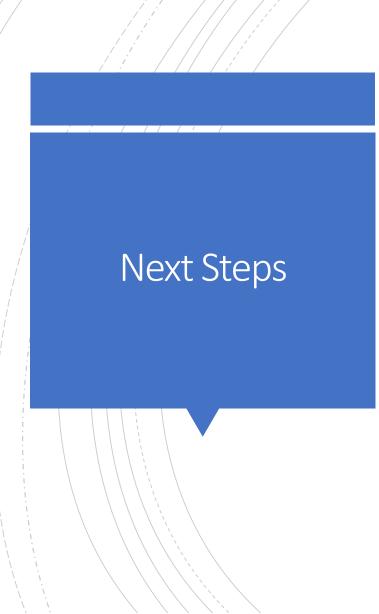


New entry sign for Waterford Museum



Comments and Feedback on Streetscape Elements Desired

- Wish list?
- Features you want to be improved?
- Feedback on options/design of streetscape elements?
- Questions/Answers on project/process/time line



- Work with Town and Advisory Committee on concept plans/drawings/specifications
- General Public Meeting for feedback
- Finalize plans, drawings and specifications
- Develop construction bid documents
- Award construction bids
- Construction

Want to see a Birds-Eye View of Waterford, the Falls, and the Rivers?

Watch this You Tube Video!

https://youtu.be/km7U2qT9tGU